#### Grand Canalscape Phase I: Phoenix Uptown and Gateway North Update

#### **General Update**

February 5, 2014

Kerry Wilcoxon City of Phoenix Street Transportation Department Safety and Neighborhood Traffic Section

# Agenda

- Grand Canalscape
  - Project overview
  - Features
- Grand Canalscape Phase I
  - Route
  - Green Gables Extension
  - Budget and Timeframe
- Grand Canalscape Phase II Proposed

### Grand Canalscape Goals

#### • Goal:

- Provide a convenient pedestrian and bicycle path along the Grand Canal throughout Phoenix
- Drive pedestrian and bicycle traffic to the canal
- Re-integrate canal into local neighborhoods
- Project focus:
  - Street crossings
  - Contiguous commuter trail
  - Neighborhood street connections
- Limits:
  - Phoenix Grand Canal Segment
    - Glendale (75th Ave at Camelback Rd) to Tempe (Priest Drive and Van Buren)

#### **Canalscape Trail Features**

All trails must be at least 10-foot wide Must include pedestrian lighting Must include pedestrian and bicycle links to neighborhood streets Will contain integrated public art May contain trail furniture and landscaping Trails are to be maintained by City of Phoenix

#### **Canalscape Crossing Features**

All crossings are controlled by City of Phoenix All crossing treatments must accommodate SRP activities

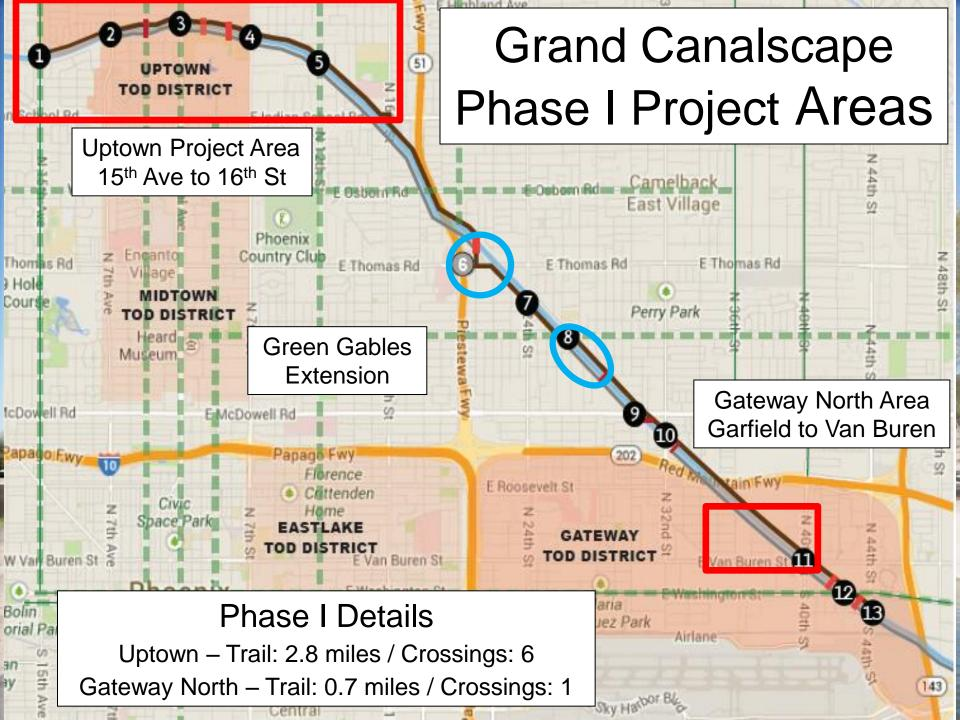
#### **Design Hierarchy:**

4.

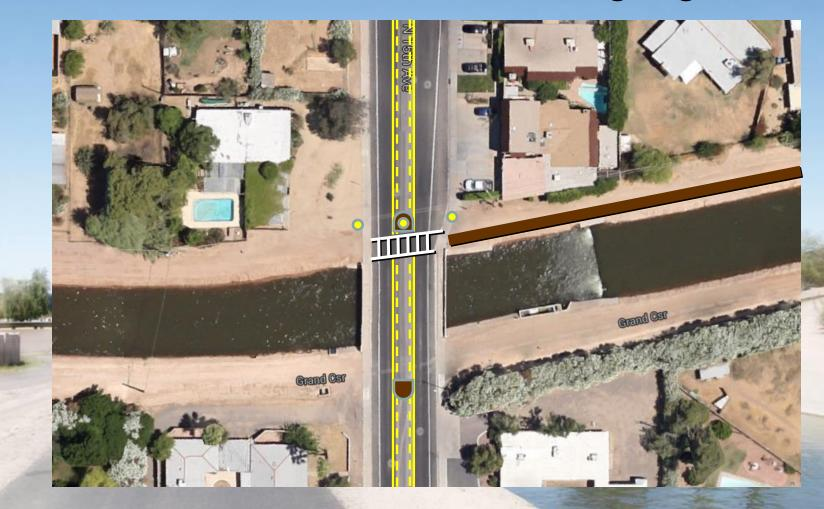
- Existing signals (preferred)
   New signals or HAWK pedestrian signals
   Unsignalized 2-stage crosswalks
  - Unsignalized but marked crosswalks

#### Phase I Overview

- Project Areas
  - Uptown
    - 15<sup>th</sup> Avenue to 16<sup>th</sup> Street
  - Gateway North
    - Garfield to Van Buren Streets
- Funding \$4,900,000
  - SRP Aesthetics: \$4,200,000
  - City of Phoenix: \$ 700,000
- Project Timeline
  - Design 2015
  - Construction 2016



## Uptown: 15<sup>th</sup> Avenue Crossing Raised Island with Flashing Lights



# Uptown: 15<sup>th</sup> to 7<sup>th</sup> Avenue Trail

Trail – North bank Direct neighborhood connection Pedestrian lighting and no bridge





## Uptown: 7<sup>th</sup> Avenue Crossing Signal Reconfiguration



# Uptown: 7<sup>th</sup> to Central Ave Trail

Trail – North bank Direct neighborhood access Pedestrian lighting and existing bridge



#### Uptown: Central Avenue Trail Signal Reconfiguration



# Uptown: Central Ave to 7th St Trail

100.00



Trail – North commuter trail South neighborhood trail Direct school campus connections Pedestrian lighting and 1-2 bridges

## Uptown: 7<sup>th</sup> Street Crossing Signal Reconfiguration & HAWK



# Uptown: 7<sup>th</sup> to 12<sup>th</sup> Streets Trail



Trail – North commuter trail South neighborhood trail Direct neighborhood connections Pedestrian lighting and one bridge

## Uptown: 12<sup>th</sup> Street Crossing Road Diet & Raised Island w/Flashing Light



# Uptown: 12<sup>th</sup> to 16<sup>th</sup> Street Trail



Direct neighborhood connections Pedestrian lighting and no bridge

# Gateway North: Garfield St to Van Buren

hnson's Big Apple

Trail – South bank Limited neighborhood connections Limited pedestrian lighting

Connection to: Mountain Park Health Center Gateway Community College

## **Green Gables Extension**

#### Thomas Road at 22<sup>nd</sup> Street

Trail modifications to existing signal

Both portions are being designed and built separately from Phase I

E Thomas Rd

Trail from Green Gables Neighborhood to Creighton Elementary School

Oak Street near 26<sup>th</sup> Street

Grand Canalscape Phase I Preliminary Budget

- Estimated Phase I Cost \$4,900,000
- •Design:
- •Art Component:
- Construction:

Total

\$ 400,000
\$ 600,000
\$3,900,000
\$4,900,000
\$ 700,000

 COP Funds
 \$ 700,000

 SRP Aesthetics
 \$4,200,000

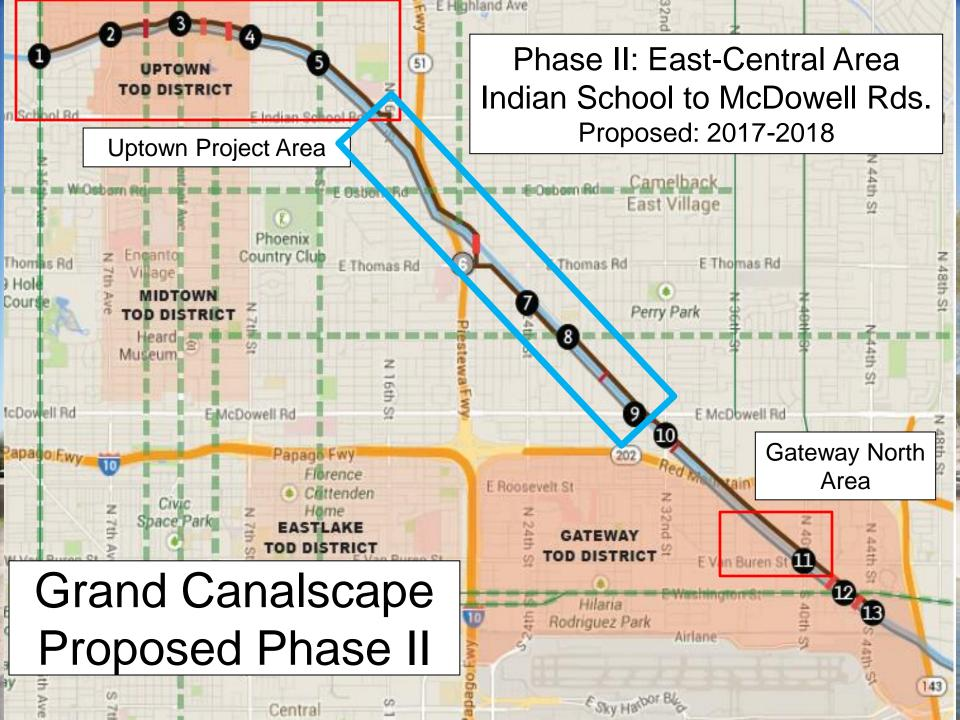
#### Grand Canalscape Phase I Next Steps

- Finalize Design Team Contract
  - Design team prime contractor (pending contract):
    - TY Lin International
  - Art component design firm selection underway
- Design and Community Outreach 2015/16
  Start of Construction Phase I: Spring 2016
  - Completion Phase I Fall 2016
     Construction <u>must be completed</u> by September 2016

Grand Canalscape Phase I Community Outreach Schedule

- Project Kick-off Open House Spring 2015
  - Location: Grand Canal Bank To be determined
- Preliminary Design Input Fall 2015
  - Individual Neighborhood/Stakeholder Meetings
  - General Public Meetings
- Secondary Design Input Winter 2015/16
  - Ground Breaking Ceremony Spring 2016
  - Grand Opening Fall 2016

Exact dates dependent on contract finalization



# Questions?

# City Contacts: Aaron Jensen 602-534-7062 aaron jensen@phoenix.gov Kerry Wilcoxon 602-262-4613 kerry.wilcoxon@phoenix.gov